Pilot Site Selection for "Community-based Sustainable Forest Resource Management" ~Procedure and Selection Results~

TAKAAKI KATO

Project Coordinator / Community-based Forest Resource Management

- 1. Pilot Activities defined in Project Design Matrix
- 2. Selection Criteria for Pilot Sites
- 3. Development of Sub-criteria and Longlist
- Development of Selection Procedures
 - 1. Stage 1: Shortlisting
 - 2. Stage 2: Field Inspection
 - 3. Stage 3&4: Consultation, Commitments, and Agreement
- 5. Result of Site Selection

Agenda 1: Pilot Activities defined in PDM

Pilot Activities defined in PDM

Output 3: Sustainable Forest Resource Management Pilot Activities, initiated by the Communities and supported/facilitated by MOFR, are implemented

Activity 3.1:	Select the Pilot Sites in accordance with the Pilot Sites selection criteria.
Activity 3.2:	Conduct community profiling in collaboration with the community people and socio-economic analysis in/around the Pilot Sites.
Activity 3.3:	Support and facilitate the Pilot Sites communities to develop Pilot Activities implementation plans.
Activity 3.4:	Support and facilitate the implementation of the plans by the communities.
Activity 3.5:	Monitor and evaluate the Pilot Activities from the viewpoint of their contribution to SFRM.
Activity 3.6:	Analyze and compile lessons learned from the Pilot Activities

Agenda 2: Selection Criteria for Pilot Site 6

Selection Criteria discussed and agreed between MOFR and JICA

No	Selection Criteria for Pilot Site		
1	Local People relying on forest resources		
2	Local people who recognize forest degradation and are willing to improve their environment		
3	Willingness of local people to participate in the pilot activities		
4	Easy access		
5	Commitment by provincial office as well as HQ of MOFR		
6	Forest management to be improved by community-based activities		
7	Significant deforestation / forest degradation		
8	Secured land without conflict with land-right/land-use		

As some of above criteria are subjective and general, measurable & objective sub-criteria were developed

Agenda 3:
Development
of Sub-criteria
and Longlist

Development of

Measurable

<u>&</u>

Objective

Sub-criteria

	Proposed Supplement Sub-criteria for Pilot Site Selection					
coring	Proposed Sub-criteria	Remarks/Comments from KATO	Comments from TF, HOD, JICA experts	Appropri teriess		
Crite	erion #1: Local People re	eplying on forest resources				
	Sub-criterion 1: Exclude communities located within XX km from Honiara and Provincial Capital Cities	Based on understanding of the dependancy on forest resources increased in proportion to the distance from town area (remote village = high dependency)	Every people in the Solomon island is dependency on the forest resources for their live hood. Remote village = higher forest dependency than urban area	•		
	Sub-criterion 2: Main or Sub-cash income source of community households is from fleir forest resources	Measuring the dependency on fixest resources through the portion of income sources. 2) Wondering the available data reparting hose-child income sources of respective Communities in advance.	1) Government statistic department would have record regards to household income sources. 2) Hard to tell forest depedancy from statistics because the value from consumption within family and community are not reflected	?		
	erion #2: Local people w	ho recognize forest degradation	on and are willing to improve their	r		
	Sub-criterion 1: Community has shopped the logging in their forest area before	Measuring the recognition and willingness of the community through stance against logging 2) Wondering appropriateness because this criterion giving negative impression towards logging	1) Wondering if there is such record at MOFR 2) Quite few communities, maybe not more than ten	7		
	Sub-criterion 2: Community has requested Government for assistance to improve their Torest" environment.	1) Measuring the recognition and willinguess of the community through action factor by community 2) Wondering if there are such records. Also need to consider the possibilities on the case that community had ever requested to field utilize but never reached to Arthur Lindows are confirm this during selection, should be oil.	1. Even though the assistance for reforestation is available from MOFF, majority of communities expects not such assistance but a provision of tools or machinaries for downstream processing 2) There must be letters coming from such communities but not sure where those are filled. 3) Provincial forest officers are aware 4) Not only the government but also NGO and donors.	•		
	Sub-criterion 3: Community has organized meeting(s) to discuss on forest management	Measuring the recognition and willinguess of the commonly through actual action taken by commonly 2) Woodering if there are such records of MAPH IRCs if you can confirm this during selection, should be ob.	I Provincial forest officers or extension officers at the value might have been invited for such communities 21 Not only the meetings but also the training for STMMdownstream processing/reforestation could be indicator. Check if there are records of the communities where such trainings were provided. 3) There are some communities that worked to owner such trainings were provided. 4) Better to check if other ministries such as Ministry of Environment and other donors apencies / donore funded projects/programmes which promote conservation work at the community level.	7		
	Sub-criterion 4: Community has worked/is working with other dance/NGOs for forest management before	Working experience with DonouthOO to be considered as community's willinguess to improve their environment	1) Need to confirm if there is any success of project implemented in the community in the past 2. There must be some form of evindence or certification 2. There must be some form of evindence or certification natural forest management activities 3.) Taking into consideration that "environment but also marine environment, better to check if other ministries such as Ministry of Environment, or other doncer agencies? Vidence funded by representations or NGO which promote natural resource management or conservation at the community level.	*		
-	arion #3: Willingness of	local people to participate in th	e nilot activities			
	No less than XX% of households in the community committed to take part in the pilot activities though filling in consent form	Measuring the communitys willingness to participation, though filling in consent form (household basis) This criticion should be applied after the shortlisting, as a part of consensus building.	Need to confirm the past history of community participation in any project. I histed of going for collecting consent from households, better to deal with tribes (or both).	7		
	Exhibe communities without consents from 1)Tribal Chiefs (incl. clan leader), 2) Nominated ChiefsWard Counsellor, 3) Church Leaders, 4) Women's Group Leader, and 5) Youth Group Leaders	Considering the potential risk of internal conflict/fispate among datas and key stakeholders 2) Considering the conflict management mechanism stakeholders in decision making process	1) Sites must be agreed by tribal members and agree next to be sign if on customary land. Altenated land, legal documents of ownership of the land to be 21 Better to have some form of set-up or committee that includes every representative and even surrounding communities.	•		
Crite	erion #4: Easy access	11	=			
	Sub-criterion 1: Exclude any provinces with less than XX regular flights / vessels a week from Honiara	Since one site should be in other province, it is required that easy access province to be selected.	Stick to the provinces that have everyday flight	•		
	Sub-criterion 2: Community has a road connection from Honiara/Capital city/airport/port/provincial forest offices	Measuring "easy access" though road connection	Approvate for implementation, monitoring and evaluation purposes Should exclude community without road connection	•		
	Sub-criterion 3: Community is located less flam XX km from Honiana/capital clies/airport/port/provincial forest offices	Measuring "easy access" though the distance from the station or airport (transit point)	Approriate for implementation, monitoring and evaluation purposes 2) Less than 20km away from the airport 3) Walking distance would be better 4) Site must be less than an hour travel by boat or car from airport or forestry stations.	•		
	Sub-criterion 4: Community has mobile and/or informet access	For easy communication with communities in pilot	maybe important but is not necessarily very importance for monitoring purpose	?		

Development of

Longlist with

Recommendations

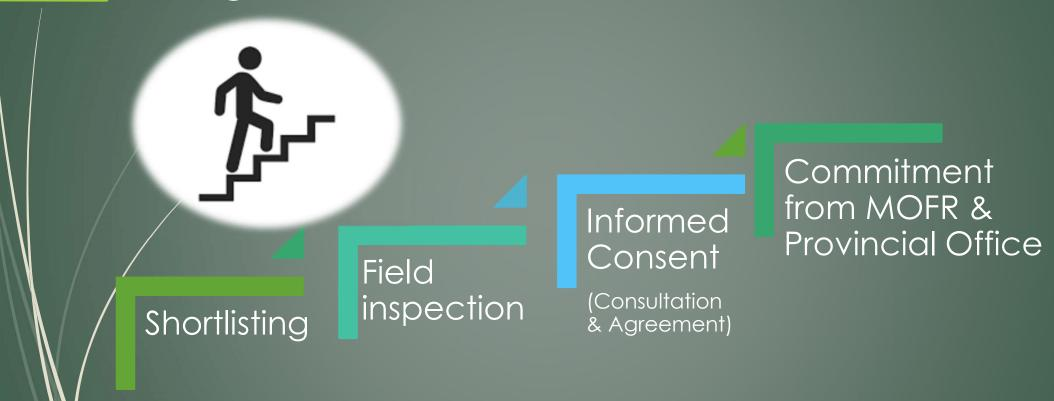
From

MOFR HQ Divisions

			Guadalcanal Pro	vince
Ī	Island	Community	Contact Person	Remarks/Comments
İ	Guadalcanal	Kommuniboli	Mr. Moses Pegoa	1) Participated in MOFR trainings in 2013 on SFM 2) Being involved in community forestry before with VETE
t	Guadalcanal (West)	Wonderer Bay		Virgin Forest is remaining
Ī	Guadalcanal (West)	Kakabona/Vulavu	Hon. Siriako Usa	Current logging is operational
	Guadalcanal	Visale	Forest Officer (G/Province)	Logged over area. Lisence is still valid
	Guadalcanal	Bulokalai	Forest Officer (G/Province)	Logged over area. Lisence is still valid
	Guadalcanal (East)	East Guale	Hon. Isaac	Current logging is operational
l	Guadalcanal (West)	Kakabona	Mr. Perenando	Kongkulai water catchment area
	Guadalcanal (East)	Tina in Bahomea and Malango regions	Tina Hydro Project Landonwers	Catchment Area of Tina Hydro Power Plant
ı			Malaita Provi	nce
ĺ	Island	Community	Contact Person	Remarks/Comments
	Malaita	West Are are	Dr. Pollard	Conservation purpose
	Malala	Falake Community (ADO Rural Farmers Association)	Mr. Liam Sau Mr. Pius Itea	Attended trainings in 2014 with MOFR on SFM Inclusion of Community Forest management in their development plan Actively implement reforestation program by themselves
Ī	Malaita	Bina	F. Kiriau & J.Usi	Close to Auki (Logged over area), Lisence is still valid
Į	Malaita	Koisuliniu	F.Kiriau & J.Usi	Close to Auki (Logged over area), Lisence is still valid
l	Malaita	Heo		Enrichment sites
	Malaita	Reo		Reforestation site
į			Western Provi	
ŀ	Island	Community	Contact Person	Remarks/Comments
L	New Georgia	New Georgia	Kedson Ago	Reforestation site
-	New Georgia	Leona	NRDF (NGO)	Already being involved in Sustainable forest Management One of the FSC certified community under NRDF
ļ	New Georgia	Gasini		Current logging is operational
l	Rendova	Pagho		Logging currently moved out
	Kolombangara	Gatere	J.Riven & R.Toirodo	Close to Gizo (Logged over area), Lisence is still valid
ļ	New Georgia	Kindu	Philip Zekele	Close to Munda (Logged over area), Lisence is still valid
	New Georgia	Patutiva	F.Maeli & J.Getman	Close to Seghe (Logged over area), Lisence is still valid
l	Kolombangara	Patupaele (kiuvai)		Current logging is operational
Ī	Shortland Islands	Male'ai	Chief Alisae	Current logging is operational
١			Makira-Ulawa Pro	ovince
I	Island	Community	Contact Person	Remarks/Comments
J	Makira (West)	Tawatana	Gilbert Tabihau	Proposed for conservation
I	Makira (East)	Karena Heights		Proposed for conservation
İ	Makira	Baoro		Enrichment Project sites
1	Makira	Kirakira	Kirakira water source committee	Kirakira water catchment area
	Makira		Makira provincial members	Provincial water catchment area
	Makira	Kaonasugu	Forest offier (Kirakira)	Close to Kirakira (Logged over area), Lisence is still valid
-	Makira	Maniihuku/Maewo	Forest offier (Kirakira) Nukukaisi Chiefs and	Close to Kirakira (Logged over area), Lisence is still valid
1	Makira	Nukukaisi	water board committee	Nukuksi water catchment area
İ			Isabel Provin	nce
	Island	Community	Contact Person	Remarks/Comments
1	Isabel	Kia		
1	Isabel	Goveo	C.Farnaku & M.Habru	Close to Buala (Logged over area), Lisence is still valid
1	Isabel	Altardyce, Luling	Forest Oficer (Allardyce)	Close to Allardyce (Logged over area), Lisence is still valid
+	Isabel	Sareai	(real dyce)	Enrichment Project sites

Agenda 4: Development of Selection Procedure

Stage-wise Selection Procedure



Shortlist

Step 3: Shortlisting

Step 2: Scoring

Step1:Pass or Failure

Longlist

Step 1: Pass or Failure

Non-Eligible Province

13

Criterion #4: Easy access

Sub-criterion: Exclude any provinces with no less than 7 regular flights / vessels a week from Honiara

Non-Eligible Location Exclusion of communities which can not identified on GIS Map

Criterion #1: Local People replying on forest resources

Sub-criterion: Exclude urban communities located within 5 km from Honiara / Provincial Capital Cities

Criterion #4: Easy access

Sub-criterion: Exclude communities located more than 60 km from Honiara/Provincial Capital Cities/airport/port

Non-Eligible type of Community

Criteria #7: Significant deforestation / forest degradation

Sub-criterion: Exclude communities without any record of large-scale logging operation in their forests

14

Step 2: Scoring for Prioritization

After Stage 1, the scoring on remaining communities will be carried out for prioritization, through applying following sub-criteria

Criterion #4: Easy access

- 1) Sub-criterion: The community has "road connection" from Honiara/Provincial Capital Cities/airport/port
- Sub-criterion: The community can be accessed from Honiara/Provincial Capital Cities within 1 hour by OBM

(60 horsepower engine = Speed Average 15not/hour = Approx. 27km/hour)

1) Road Connection: 2 / No Road Connection: 0

2) Accessible within 1 hour by OBM: 2 / Not accessible: 0

Criteria #5: Commitment by provincial office as well as HQ of MOFR

Sub-criterion: Village extension officers (Reforestation) are currently stationed at the community / nearby community

Yes: 2/ No: 0

Criterion #2: Local people who recognize forest degradation and are willing to improve their environment

Sub-criterion: Community has worked/is working with NGOs, Donor funded project, or other organization for forest management, forest/biodiversity conservation, downstream processing

Yes: 2 / No: 0

Criterion #2: Local people who recognize forest degradation and are willing to improve their environment

Sub-criterion: Community has been engaged with some activities of MOFR (SFM Training, Milling Training, and Reforestation Activity)

SFM Training: 3 / Reforestation: 2 / Milling Training: 2 /

NIL: 0

Step 3: Shortlisting

Score List of Communities

Shortlist of
Communities in
Guadalcanal
Province

Shortlist of Communities in Rural Provinces

Select 1st top scored community

Select top 2 high scored communities

Result of Shortlisting

Shortlist for G	uadalcanal Province			
Province	Community	Scoring	Priority	
Guadalcanal	Kommuniboli	9	1 <	
	Visale	6	2	
	Tina	2	3	
Shortlist for O	ther Rural Provinces			
Province	Community	Scoring	Priority	
Malaita	Falake	11	1	▲ High Priority
Western	Bagho/Bago	8	2)
Western	Gatere	8	2	In order to select one more site for
Western	Kindu	8	2	field inspection, further information
Western	Patupaele (kiuvai)	8	2	related with below will be collected.
Malaita	Bina	6	7	- Existense of Natural Forest - Land Dispute
Western	Patutiva	6	7	- Existense of Community
Malaita	Koisuliniu	4	9	Organization
Malaita	Reo	4	9	- Community's involvement into
Isabel	Kia	4	9	Logging
Isabel	Sareai	4	9	
Western	Gasini	4	9	
Cental	Haroro	0	14	▼ Low Priority

Stage 2: Field Inspection

PURPOSE OF FIELD VISIT & INSPECTION

Objective 1: To collect necessary information for below Criteria as well as Community Profile

Criterion #2: Local people who recognize forest degradation and are willing to improve their environment

Sub-criterion: Community has requested Government, Donor, NGO, or any other organization for assistance to improve their "forest" environment

Criteria #6: Forest management to be improved by community-based activities

Sub-criterion: Forest resources in their land are utilized and managed by community in a traditional/conventional way

Criteria #8: Secured land without conflict with land-right/land-use

Sub-criterion: Exclude the community suffered from land dispute with neighboring communities/tribes

Objective 2: To conduct Boundary Survey for preparation of Forest Inventory (Not been possible to carry out during inspection)

Criteria #8: Secured land without conflict with land-right/land-use

Sub-criterion: There is no less than 2 ha of forest at their land allocated for pilot activities and secured by IGNOWNERS (Not been possible to confirm size of the land allocated for SFRM during inspection, but to be confirmed during land use planning)

Objective 3: To provide awareness for Sustainable Forest Management

Objective 4: To encourage community to formulate consensus among all tribes/clans (incl. resourceowners as well as its users), in order to submit EOI in SFM activities to MOFR, in written.

18

Stage 3: Informed Consent (Consultation and Agreement)

 Conduct consultation with Provincial Government and shortlisted communities for informed consent

Consultation with Provincial Executives

Project Orientation (Project Design, Modality, Concept of Cb-SFM)

Community Consultation (Roles and Responsibilities, Land Dispute, Land-use)

MOU signing (consent forms attached)

Criterion #3: Willingness of local people to participate in the pilot activities

Sub-criterion: Community shall submit a formal consent on participating pilot activities (consent shall be given especially from 1)Tribal Chiefs (incl. clan leaders), 2) Counsellor of Chief and Ward Counsellor, 3)Church Leader, 4) Women/Youth Leader (if any), though filling in consent form)

Criteria #8: Secured land without conflict with land-right/land-use

Sub-criterion: There is no objection from any community members as well as neighboring communities regarding the boundaries and land use for pilot activities

Step 4: Commitment from MOFR and Provincial Offices

Obtain
endorsement for
the result of
selection from
Provincial MOFR
Office





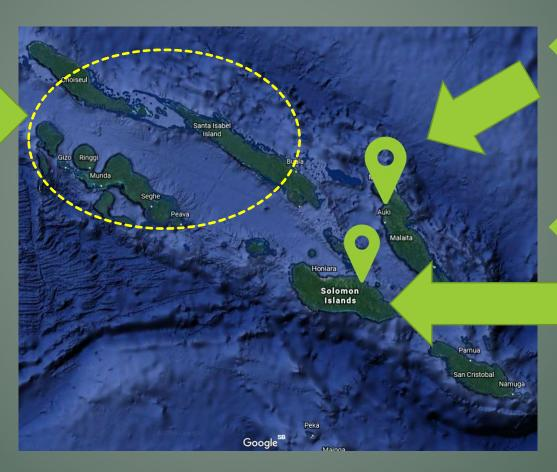
Criteria #5: Commitment by provincial office as well as HQ of MOFR

Sub-criterion: Both MOFR HQ and Provincial Office endorse the pilot site and agree to secure allocation of resources (HR, Budget, Equipment/ Machinery etc.) for the pilot activities

Sub-criterion: MOFR HQ issues an official instruction, in written, to Provincial Office for the engagement of MOFR officers in province, including extension officers at village-level, for close support to and monitoring on the pilot activities

Agenda 5: 20 Result of Pilot Site Selection

MOFR is willing to identify one more site in western region of Solomon Islands



- FALAKE Community, West Malaita
- KOMUNIBOLICommunity,Central EastGuadalcanal

MOU signed amongst Community, MOFR and the Project

Komuniboli Community Guadalcanal Province

Memorandum of Understanding

fo

Implementation of Pilot Activities for Community-based Sustainable Forest Resources Management

amongst

Komuniboli Community

(Ward 16, East-central Guadalcanal Constituency, Guadalcanal Province)

and

Ministry of Forest and Research, Solomon Islands Government

an

The Project on Capacity Development for Sustainable Forest Resource Management in Solomon Islands

Ministry of Forest and Research

The Project on Capacity Development for Sustainable Forest Resources Development

The state of the s

Dr. Vaeno Vigulu

Permanent Secretary / Project Director

De 1011

Richard Raomae

Director - Plantation Development and Reforestation Division

Lawrence Pago

Chief Forest Officer (Reforestation)
Guadalcanal Provincial Office

Jacob Kinai

Legal Advisor

Kevin Alu

Director – Operation Section of Forest Industry Division

Falake Community Malaita Province

Memorandum of Understanding

for

Implementation of Pilot Activities for Community-based Sustainable Forest Resources Management

amonast

Falake Community (Ward 4, West Kwara'ae Constituency, Malaita Province)

and

Ado Rural Farmers Association Inc.

and

Ministry of Forest and Research, Solomon Islands Government

and

The Project on Capacity Development for Sustainable Forest Resources

Management in Solomon Islands

Ministry of Forest and Research

The Project on Capacity Development for Sustainable Forest Resources Development

Name Samuel Pita Vazu

Jacob Kinai

Supervisor to Undersecretary of MOFR/

Acting Project Manager

Signature

> Date 26/11/2005

20/11/0010

> Name Julias Houria

➤ Position title Director — Timber Utilization and Downstream Processing Division

nd Chief Forest Officer – Malaita Provincial Forestry Office in Auki


Francis Kiriau

gnature choose


25/11/18

26/11/18

Kumoniboli Community



Falake Community



TANGIO TUMAS!